

- The Upstream Storage and Deceleration Length includes:

 US-40: Estimated Queue Storage plus 340' Deceleration
- K-10 Off-ramps: Estimated Queue Storage plus 700' Deceleration
 City Side Streets: Estimated Queue Storage

The Functional Area information shown on this Exhibit requires the intersections to be interconnected to operate as a coordinated system. AREA TRANSPORTATION PLAN

US-40/West 6th Street and K-10 Interchange

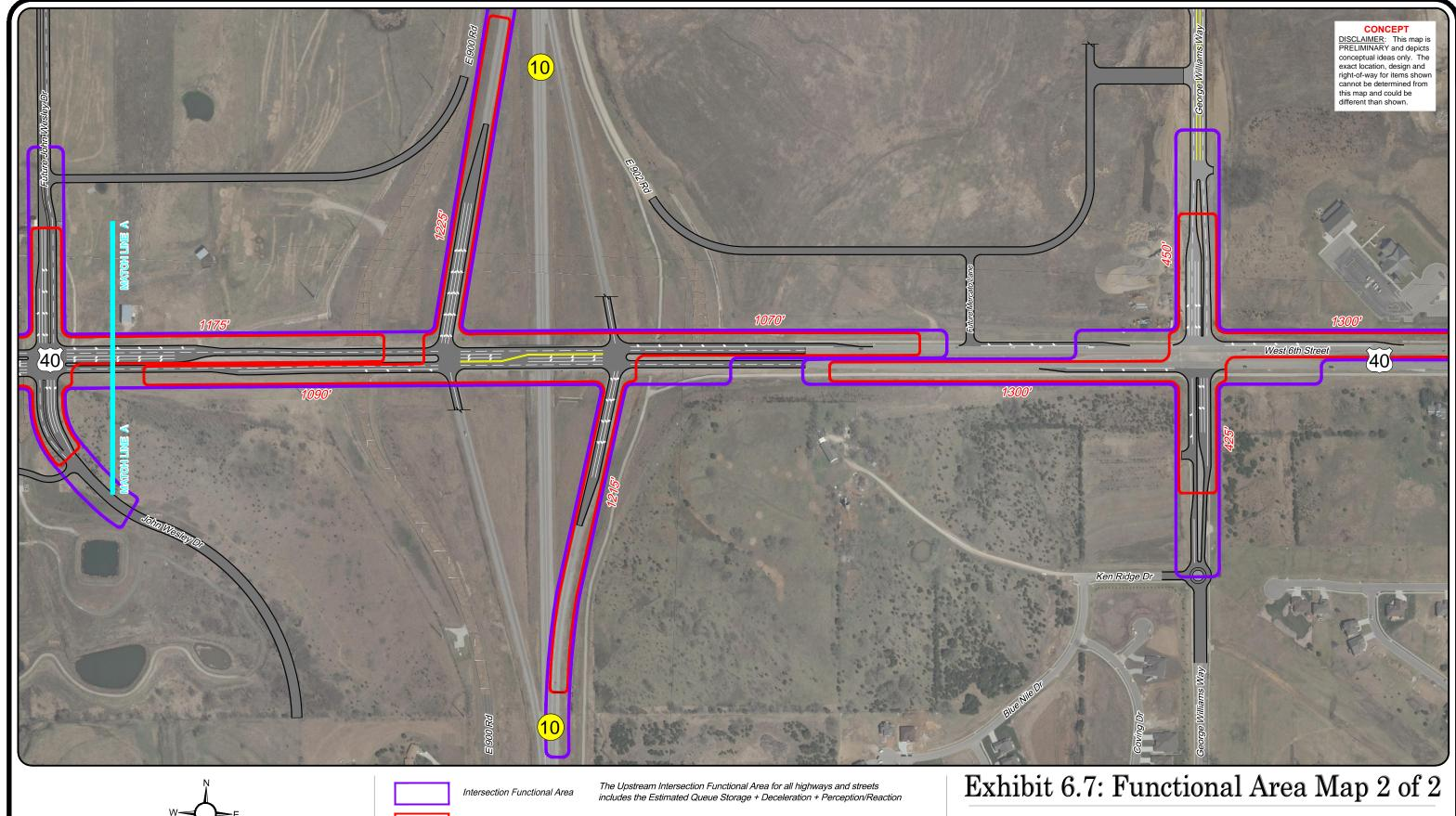


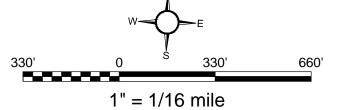


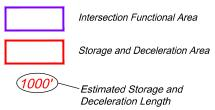




KDOT Project: 40-23 KA-1869-01 Date Prepared: March 2012







- The Upstream Storage and Deceleration Length includes:

 US-40: Estimated Queue Storage plus 340' Deceleration
- K-10 Off-ramps: Estimated Queue Storage plus 700' Deceleration
 City Side Streets: Estimated Queue Storage

The Functional Area information shown on this Exhibit requires the intersections to be interconnected to operate as a coordinated system. AREA TRANSPORTATION PLAN

US-40/West 6th Street and K-10 Interchange







KDOT Project: 40-23 KA-1869-01 Date Prepared: March 2012